
# PLANNING FOR DOWNTOWN

Los Angeles Department of City Planning





### RE:CODE LA ZONING ADVISORY COMMITTEE MEETING

### AGENDA

- DOWNTOWN CONTEXTS
- GENERAL DEVELOPMENT STANDARDS
- PARKING
- LANDSCAPING





### CONTEXT-BASED APPROACH



 EACH CONTEXT HAS DIFFERENT PHYSICAL AND FUNCTIONAL NEEDS

#### **RELATING TO:**

- STREET, ALLEY, BLOCK PATTERNS
- BUILDING PLACEMENT & HEIGHT
- DISTRIBUTION & INTENSITY OF
  LAND USES
- DIVERSITY OF MOBILITY
  OPTIONS

Downtown Planning



# CONTEXTC

### low intensity single use zone districts

## CONTEXT A


high intensity mixed use zone districts

# CONTEXT B

mid intensity light and heavy industrial zone districts




### CONTEXT A











## CONTEXT C





### CONTEXT & GENERAL DEVELOPMENT STANDARDS



- CONTEXT IS THE FRAMEWORK FOR SETTING GENERAL
  DEVELOPMENT STANDARDS
- ANALYZING GENERAL DEVELOPMENT STANDARDS FOR ALIGNMENT WITH CONTEXT BOUNDARIES





### PARKING OBJECTIVES

- TAILOR PARKING REQUIREMENTS FOR THE
  NEEDS OF DIFFERENT AREAS
- CONTEXT A ENCOURAGE INFILL
  DEVELOPMENT, DENSITY AND INTENSITY.
  PROMOTE A WALKABLE ENVIRONMENT AND
  SUPPORT TRANSIT
- **CONTEXT B** PROTECT AND SUPPORT JOBS BASE AND GOODS MOVEMENT
- CONTEXT C PROTECT AND SUPPORT
  RESIDENTIAL NEIGHBORHOOD CHARACTER



### Downtown Planning



### LANDSCAPING OBJECTIVES

- PROVIDE GUIDANCE FOR THE FULL RANGE OF
  PLACE TYPES
- PROTECT EXISTING TREES AND VEGETATION
- INTEGRATE SUSTAINABILITY MEASURES
- CONTEXT A ENHANCE ARCHITECTURAL FEATURES AND PROMOTE AN ATTRACTIVE PRIVATE AND PUBLIC REALM
- CONTEXT B SUPPORT FUNCTIONAL
  PURPOSES WHILE ADDRESSING AIR QUALITY,
  HEAT ISLANDS, AND BUFFERING
- CONTEXT C REINFORCE NEIGHBORHOOD
  CHARACTER WITH GARDEN LANDSCAPING



#### Downtown Planning

