Los Angeles Department of . City Planning • Virtual Scoping Meeting

- Fourth & Central Project
- ENV-2021-4071-EIR
- 400 S. Central Ave
- March/23, 2022
- 5:30 pm

#### **Meeting Instructions**

- Attendees will have the opportunity to ask questions regarding the environmental review process and the Project after the presentation
- Via Zoom: Use the "**raise hand**" icon to indicate your desire to speak
- Via telephone: Press \*9 to "raise hand", listen for the last 4 digits of your phone number to be called, press \*6 when prompted to unmute yourself

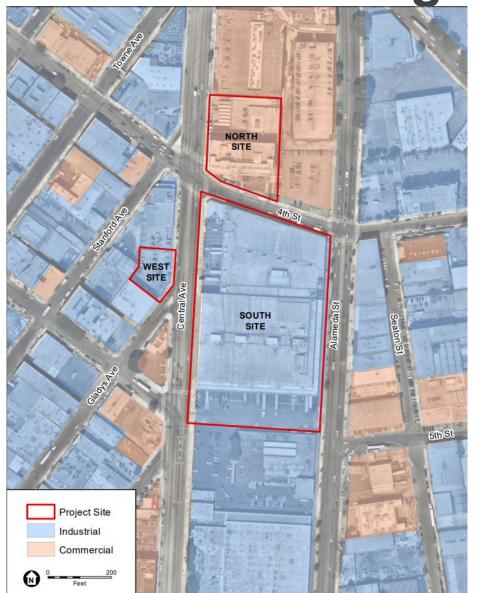
## Agenda and Objectives

- Provide an overview of the Project
- Walk through the Project review including the Environmental Impact Report (EIR) process
- Explanation of how to submit public comments
- Answer questions regarding the EIR process and Project specific questions

### **Project Location and Vicinity**



#### **Project and Surrounding Uses**



#### **Existing Land Use and Zoning**

#### Land Use Designation: Light Manufacturing

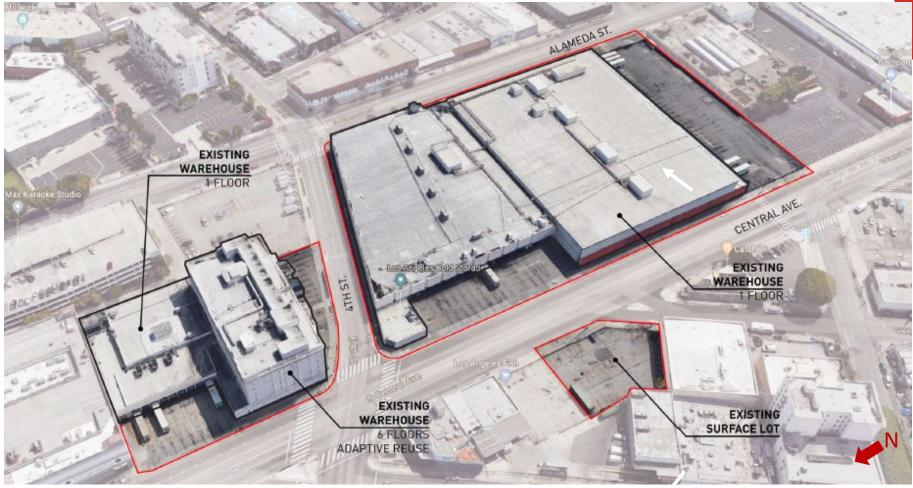
Commercial Manufacturing Limited Manufacturing Light Manufacturing Heavy Manufacturing Hybrid Industrial


#### Zoning: M2-2D/M2-2D-O








#### Existing Conditions and Aerial View of Site















## **Project Overview**

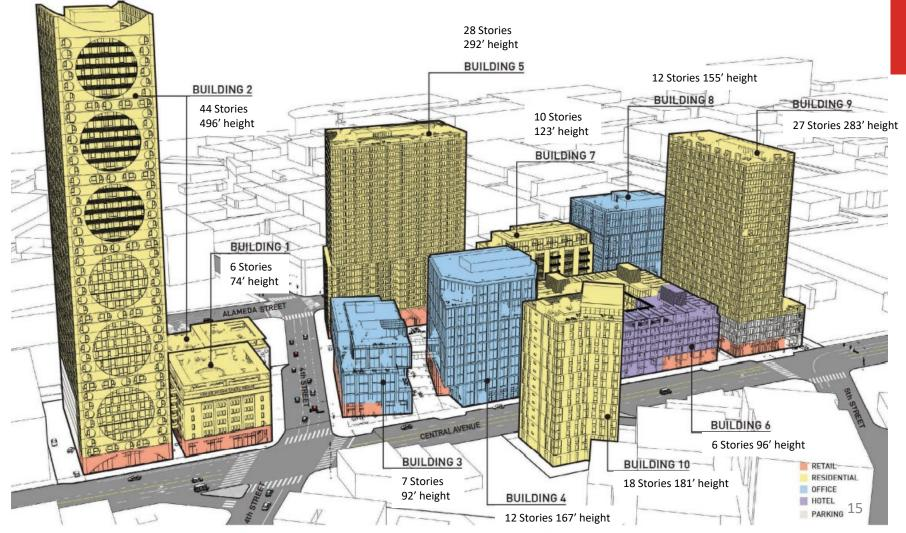
Project Site : 7.6 acres (333,602 sf) Total Floor Area : 2,318,534 sf FAR : 6.95:1

<u>Residential</u> : 1,521 du (1,731,849 sf ) <u>Office</u> : 411,113 sf <u>Retail/Restaurant</u> : 101,088 sf <u>Hotel</u> : 68 rooms (74,484 sf)

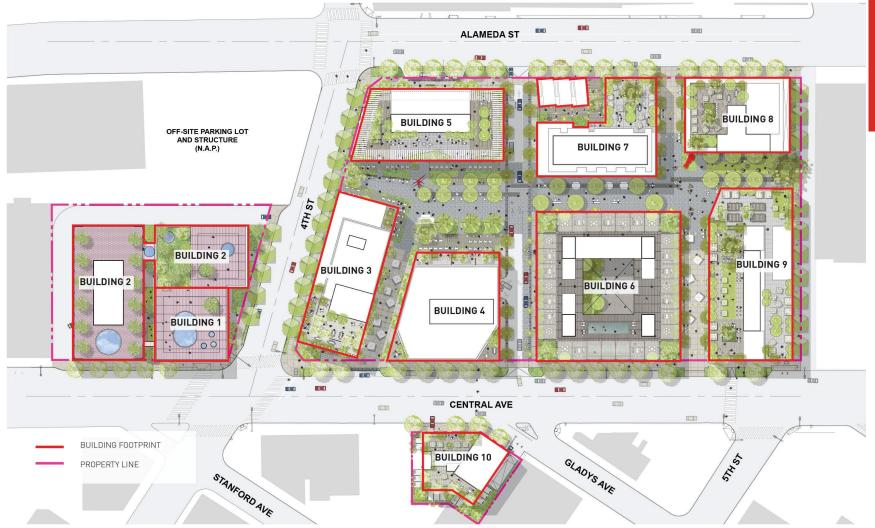


<u>Parking</u>: 2,475 spaces <u>Private Open Space</u>: 163,325 sf <u>Publicly Accessible Open Space</u>: 90,113 sf

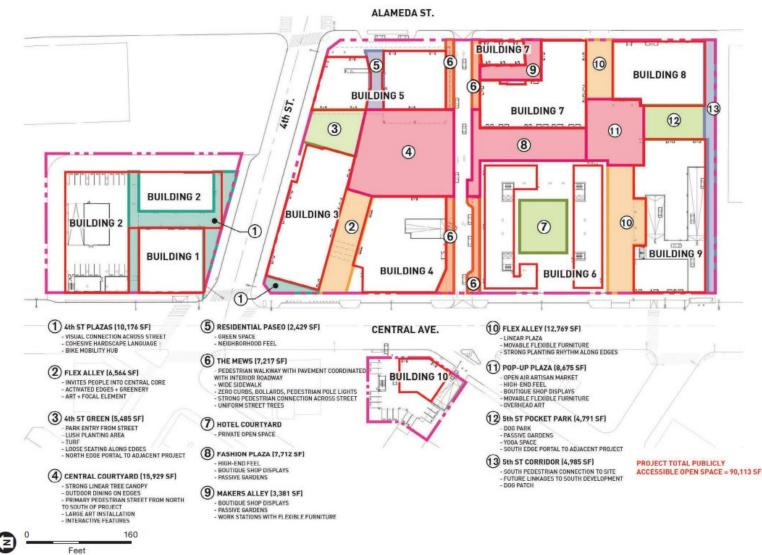
#### **Project Overview**



#### Site Plan




#### **Publicly Accessible Open Space**



17

# Los Angeles City Planning

#### **Design & Architecture**



## **Design & Architecture**



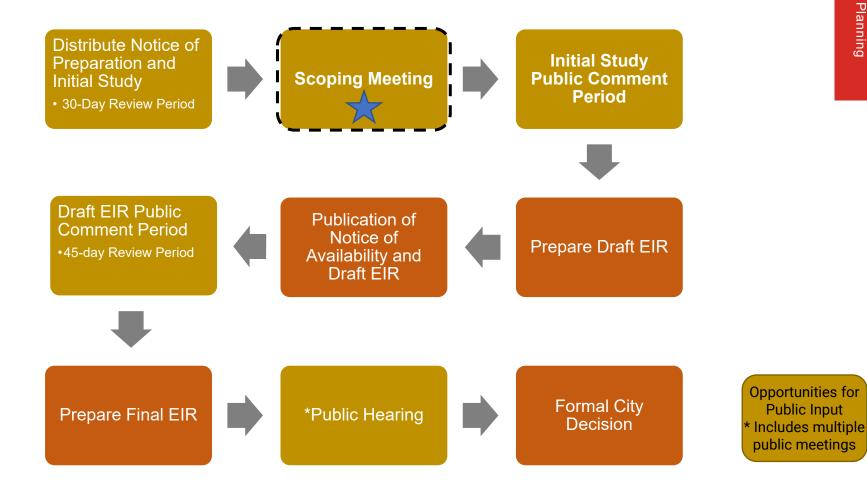
#### **Design & Architecture**



## **Discretionary Actions**

- General Plan Amendment to amend the land use designation from
  Light Industrial to Regional Commercial
- Vesting Zone Change and Height District Change from M2-2D/M2-2D-O to C2-2
- Affordable Housing Development Incentives under Measure JJJ
- Main Conditional Use Permit for alcohol sales
- Site Plan Review
- Vesting Tentative Tract Map for subdivision purposes
- Development Agreement between the Applicant and the City of Los Angeles

#### **Project Milestones**



## **EIR Scope and Contents**

#### Impacts Found to be Less Than Significant

- Aesthetics
- Agriculture & Forestry Resources
- Biological Resources
- Hazards & Hazardous Materials
- Hydrology & Water Quality
- Mineral Resources
- Wildfire

#### Topics to be Analyzed in the EIR

- Air Quality
- Cultural Resources
- Energy
- Geology & Soils
- Greenhouse Gas
  Emissions
- Land Use & Planning
- Noise

- Population & Housing
- Public Services
- Recreation
- Transportation
- Tribal Cultural Resources
- Utilities & Service
  - Systems

#### How to Submit Public Comments

Through mail:

Attn: Alan Como, AICP City of Los Angeles Department of City Planning 221 N. Figueroa Street, Suite 1350 Los Angeles, CA 90012

Reference: Fourth & Central Project

- Through email: <u>alan.como@lacity.org</u>
- All written comments must be submitted by 4:00 p.m.
   April 11, 2022
- For more information about the project please visit: <u>https://planning.lacity.org/develop</u> <u>ment-services/eir/fourth-central-</u> <u>project</u>

Submitting a question or comment during the following Q & A portion of the meeting **DOES NOT** constitute a formal written comment to be included as part of the NOP comment period.

#### **Questions and Answers**

- Via Zoom: Use the "raise hand" icon to indicate your desire to comment/ask questions
- Via telephone: Press \*9 to "raise hand", listen for the last 4 digits of your phone number to be called, press \*6 when prompted to unmute yourself

#### **Questions & Answers**

